## Interagency Fire Occurrence Reporting Module

## Refresher For Editors, Reviewers & Certifiers

Jennifer Humphrey AICC Emergency Operations Coordinator BLM – Alaska Fire Service 907-356-5690 jhumphre@blm.gov Jennifer Hrobak Program Analyst/Fire Planner BLM – Alaska Fire Service 907-356-5866 jhrobak@blm.gov

2024

## 2023 Summary

# 399 total between April 2 and September 29 346 Wildfires 53 False Alarms

## Certified between 5/15/23 - 2/13/2024

## Policy Requirements

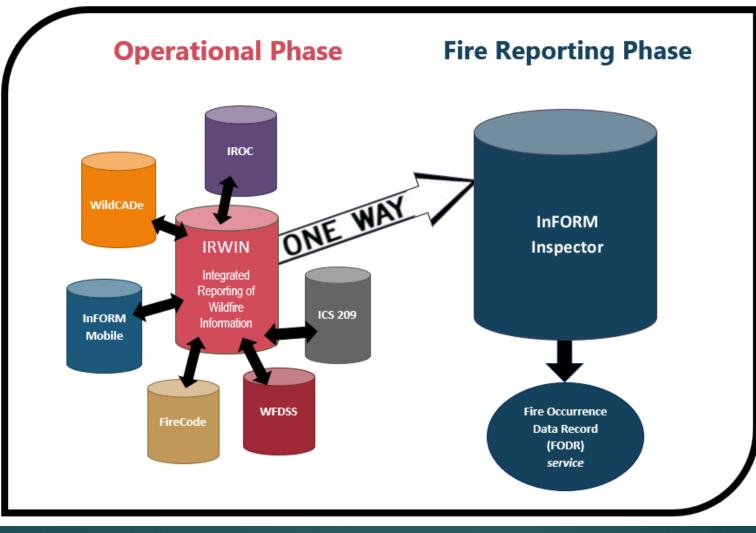
Alaska Statewide Operating Plan of the Alaska Master Agreement

Protecting Agency vs Jurisdictional Agency Responsibilities

### AICC's role

 Agency Specific Fire Reporting Policy (certifiers, timelines, etc.)

## Operational vs Fire Occurrence Data



\*Modified from graphic by K. Stringer DOI OWF and USDA FS FAM

## Impact

- Once you edit a field in InFORM, IRWIN updates are over for that field
- Once you Certify a fire in InFORM, IRWIN updates are over for all fields
- If you unCertify, updates will resume ONLY for fields that were untouched in InFORM
- Refrain from edits in InFORM during the operational phase

# Fire Occurrence Data Records (FODR)

- InFORM creates FODR for new incidents (separate dataset)
- Historical records (1992-2019) uploaded to InFORM
  WFMI (BLM, NPS, BIA)
  NASF FTP uploads (DOF)
  FireStat (USFS)
  FMIS (in progress) (FWS)
  AK Data Issues (Duplicates!!!) Questions so far?

## Alaska Business Rules for InFORM

## <u>General Rules:</u>

- 1) ALL FODR must be initiated via WildCADe, NOT in IROC or InFORM Mobile.
- 2) Do NOT edit or certify anything that is not "yours". Certifier = POO Jurisdictional Agency
- 3) Update the AK Certifiers Contact List on SharePoint annually (spring) or more often if needed.



## **REMINDER:**

### InFORM - Interagency Fire Occurrence Reporting N



Documents > InFORM Document Library

- New	🗸 ក Upload 🗸 🜐 Edit in grid view 🖄 Share 👄 Copy link 🚑 Sync	⊥ Download
ß	Name 🗸	Modified ${\scriptstyle \lor}$
	2024 Dispatch Reports	April 19
-	Archive	March 15, 2022
X	2024 InFORM Certifiers for Alaska.xlsx	April 22
	InFORM required fields 2024.xlsx	April 19
	InFORM.url	June 6, 2023
	Count	



SharePoint: <u>AICC – InFORM</u> <u>Doc Library</u>

### \*\*Request Access\*\*

- Jennifer Humphrey
- Jennifer Hrobak (Backup)
- Ray Crowe (Backup)

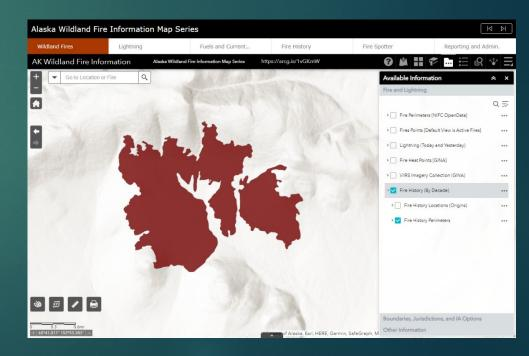
### \*\*Save Page\*\*

- "Follow" on SharePoint
- Bookmark
- AICC Dispatch
   Operations → InFORM

## <u>General Rules (Continued):</u>

- 4) Wildfires & False Alarms + New for 2024: Structure/Vehicle/Debris Fires & Non-Statistical Fires require certification.
- 5) RX Fires may require certification (agency-specific policy).
- 6) Certifying the FODR (aka Fire Report) = certifying the final fire PERIMETER
- 7) If using InFORM Field Maps App for collecting perimeters, **MUST** notify host unit GIS staff.

INSPECTOR v2.0		🔺 AK - JENNIFER HROBAK (GISS) 👻
Flat		+ Find address or place Q
REPORT EDIT CLC	ACTIONS -	- *
This incident is Certified a		
LAST MODIFIED: 10/17/2022 AT 1	8:48 AM (INFORM INSPECTOR)	
NAME	Flat	Stor as my
ID	2022-AKTAD-000459 CECERTIFY INCIDENT	
DISCOVERY DATE	07/04/2022 at 12:21 PM	1. Noting Son 5
FIRE SIZE	1581.9	3 8 7 8 6
INCIDENT		· { • } } } ?
INCIDENT NAME *	Flat	is low
INCIDENT TYPE *	Fire	$\alpha / \nu$
INCIDENT CATEGORY	Wildfire	L
UNIQUE FIRE IDENTIFIER *	2022-AKTAD-000459	
LOCAL INCIDENT IDENTIFIER *	000459	
FIRECODE *	PS6J	
FORID *	{5CDE1742-5674-45B7-9D83-74B0A0AB4D55}	1 km
RELATED IRWIN ID	{E2BA228C-8FE6-4785-B428-1251B4583651}	



### Process Rules:

**Operational Phase -**

1) Do **NOT** edit InFORM. WildCADe only.

Fire Reporting Phase -

- 2) Protecting Agency/Dispatch Office ensure ALL InFORM Required fields are complete & accurate.
- 3) ALL affected Jurisdictional Agency & BLM DM-620 reps and AICC Tactical Desk notified for certification – 15 Days Called out

INCIDENT	Required	Shared	InFORM only
Incident Name	x	Х	
Incident Type Kind	х	Х	
Incident Type Category	х	Х	
Unique Fire Identifier	х	Derived	
Local Incident Identifier	х	Х	
Fire Code	If applicable	Х	
IrwinID	Х	Х	
FS Job Code	If applicable	Х	
ABCD Misc			
Is FS Assisted	If applicable	Х	
POINT OF ORIGIN			
Latitude	х	Х	
Longitude	х	Х	
POO Landowner Kind	х	Х	
POO Landowner Category	х	Х	
GACC	х	Derived	
POO State	х	Derived	
POO County	х	Derived	
Dispatch Center ID	х	Х	
Derived Dispatch Center ID			
POO Jurisdictional Agency	х	Derived	
POO Jurisdictional Unit	х	Х	
POO Protecting Agency	х	Derived	
POO Protecting Unit	х	Х	
FireDepartmentID			
Fire Intensity Level			
WIMS Weather Station Identifier			
Fire Detection Method	Х		Х
MULTIAGENCY RESPONSE			
Responding Agencies			
SIZE			
Calculated Acres			
Fire Size	х	Х	
CHRONOLOGY			
Fire Ignition Date Time			
Fire Discovery Date Time	Х	Х	

- 4) Final Fire Report Package **includes** uploading to AICC InFORM SharePoint:
  - WildCADe Incident Card



- Daily Narrative Report (AICC will produce narrative report for DOF & USFS)
- Incident Specific Cost Share Agreements
- 5) Multi-jurisdictional Fires:
  - All agencies CAREFULLY review
  - Send ALL edits/corrections to dispatch to update in WildCADe
  - Jurisdictional Agency at POO is Certifier

6) Exceptions!!!! Can edit in InFORM (Does not pass through IRWIN):

### \*<u>Required - Completed By Dispatch in InFORM:</u>

- Fire Detection Method
- Initial Response
- Fuel Group
- Fuel Model
- Suite of Fire Cause fields (Except 1<sup>st</sup> level Fire Cause Human, Natural, or Undetermined. Passed through IRWIN)

These are not exchanged through IRWIN!!

\*Other fields – Available for Agency Use


- ► POO Fire Intensity
- WIMS Weather Station Identifier
- Cause Investigated?
- ► Is Trespass?
- In Fuel Treatment?
- ► In NFPORS?
- Report Narrative



 7) AICC Tactical Desk – Archiving certified reports & final fire package documentation

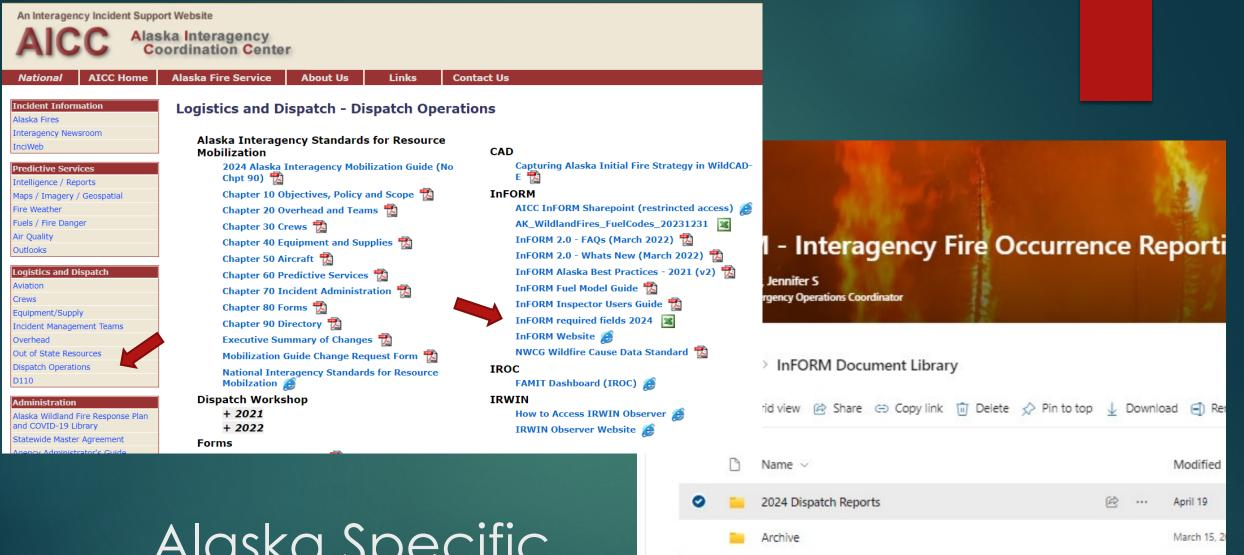
Beyond this, up to individual agencies to meet their policies.







Common Issues and New Updates



2024 InFORM Certifiers for Alaska.xlsx

InFORM required fields 2024.xlsx

InFORM.url

X

8 hours ago

About a mir

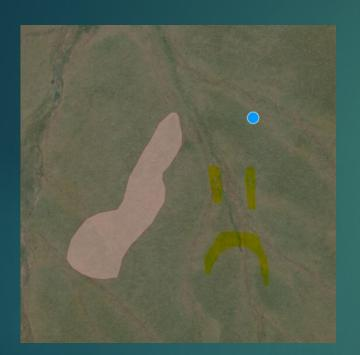
June 6, 2023

Alaska Specific Required Fields

	Required	Shared	InFORM only	INCIDENT CATEGORY *	Wildfire -				
Incident Name	Х	X							
Incident Type Kind	Х	X		UNIQUE FIRE IDENTIFIER *	2024-AKFAS-411039				
Incident Type Category	Х	X		LOCAL INCIDENT					
Unique Fire Identifier	Х	Derived		IDENTIFIER *	411039				
Local Incident Identifier	Х	X		FIRECODE					
Fire Code	If applicable	X		FIRECODE	RW55				
FORID	Х		X	FORID *	{949977EC-5A7B-4DD3-88CD-95E3006F9E				
IrwinID	Х	X							
FS Job Code	If applicable	X		RELATED IRWIN ID	{0AF44FBD-BD05-438F-B8D3-5ADDE4542073}				
ABCD Misc				USFS JOB CODE PREFIX	PN				
Is FS Assisted	If applicable	X		USES JOD CODE EREFIX	PN				
IGIN				ABCD MISC					
Latitude	Х	X		ADCD IVIISC					
Longitude	Х	X			True				
	Х	X		IS FS ASSISTED	True				

## Programmatic enforcement only up to a point...

## POO and Perimeters



	Individ	ual or Private Corpora	tion
	🗌 Alaska	Native Claims Settler	ment Act
PERIMETER			
FEATURE CATEGORY	Wildfire Final F	ire Perimeter	
MAP METHOD	Mixed Method	s	
FEATURE STATUS	Approved		
PERIMETER DATE/TIME	09/15/2022 at	11:53 AM	
CREATE DATE	- 220		
FORID	{F8162AEC-E3	61-4C85-BAE3-5847	3E653612}
PERIMETER SOURCE	Final Fire Featu	ire Service	
Landowner Kind	Landowner Category	Calculated Acres	User Acres
Private	Individual or Priv	0.08	
Total:		0.08	



This incident is complete and ready to be certified.

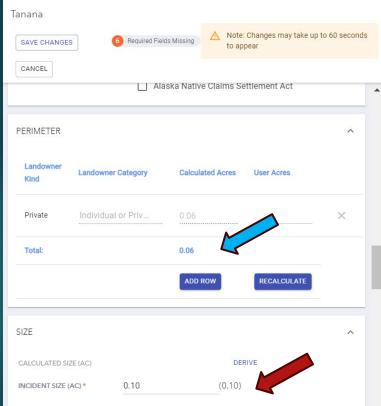
Warning: Origin is outside perimeter

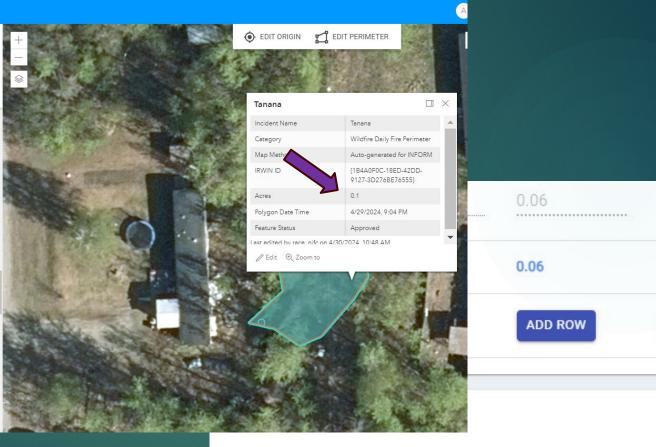
CERTIFY INCIDENT

### Certification in InFORM certifies the perimeter. If it is wrong, don't do it!

## Calculated Size vs Current Size

#### INSPECTOR v2.0.36





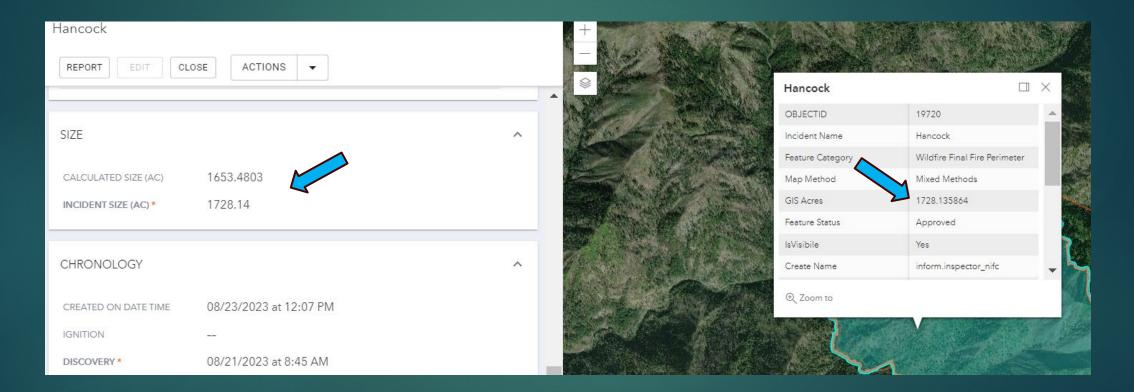


RECALCULATE

DERIVE

(0.10)

## Calculated Size vs Current Size, con't



## Ownership Breakdown – Must Verify

PERIMETER			^
FEATURE CATEGORY	Wildfire Final Fi	re Perimeter	
MAP METHOD	Image Interpret	ation	
FEATURE STATUS	Approved		
PERIMETER DATE/TIME	10/20/2022 at 2	2:29 PM	
CREATE DATE			
FORID	{A90BDCE9-08	DE-4B77-9C87-0EA0	08F692049}
PERIMETER SOURCE	Final Fire Featu	re Service	
Landowner Kind	Landowner Category	Calculated Acres	User Acres
Federal	Bureau of Land	54897.27	
Other	State or Equivale	128908.33	
Private	Alaska Native Cl	21965.82	
Federal	Bureau of Indian	159.99	
Private	Individual or Priv	125.64	
Total:		206057.05	

			0	whership	Dieakuowi	1 3126. 7.7	
PPM5	231185 PDPPM5	Hog Butte		L	TAD	206,05	7.0 (
Unit ID	U	nit Name		Option	Acre	es	
AKDYN	Doyo	n, Limited		Full	21,63	37.84	I
AKDYN	Doyo	n, Limited		Limited	21	.54	I
AKVLN	MTN	T, Limited		Full	303	3.93	I
AKVLN	MTN	T, Limited		Limited	2.	51	I
АКАКА	Native	Allotments		Full	159	9.98	I
AKADD	Anchora	ge Field Office		Limited	3,11	3.58	I
AKCYD	Central Yu	Central Yukon Field Office Limited 51,78		83.71	I		
AKPI	Dovon Limited	ANCSA Regional/AP	AFS				21,659.38
AKDI-	Boyon, Ennod	, anoo, anogionali, a	7 GI 🕁				
AKDI	MTNT, Limited	ANCSA Village/AFS	AFS				306.44
	Native Allotments	ments BIA AFS		159.98			
	Anchorage Field Of	f BLM	AFS				3,113.58
	Central Yukon Field	BLM	AFS		4		51,783.71
	Private	AK DNR	AK [	DNR			97.58
	AK Dept. Natural Re	AK DNR	AK I	DNR		1:	28,936.41
	Unit ID AKDYN AKDYN AKVLN AKVLN AKAKA AKADD AKCYD AKPI AKDI	Unit ID       Unit ID         AKDYN       Doyo         AKDYN       Doyo         AKDYN       Doyo         AKVLN       MTN         AKVLN       MTN         AKAKA       Native         AKADD       Anchorag         AKCYD       Central Yu         AKDI       Doyon, Limited         AKDI       MTNT, Limited         AKDI       Native Allotments         Anchorage Field Of       Central Yukon Field         Private       Private	Unit ID       Unit Name         AKDYN       Doyon, Limited         AKDYN       Doyon, Limited         AKVLN       MTNT, Limited         AKVLN       MTNT, Limited         AKAKA       Native Allotments         AKADD       Anchorage Field Office         AKCYD       Central Yukon Field Office         AKDI       MTNT, Limited         AKDI       ANCSA Regional/AF         AKDI       MTNT, Limited         AKDI       MTNT, Limited         AKDI       ANCSA Village/AFS         Native Allotments       BIA         Anchorage Field Of       BLM         Central Yukon Field       BLM	PPM5     231185     PDPPM5     Hog Butte       Unit ID     Unit Name     Doyon, Limited       AKDYN     Doyon, Limited     AKDYN       AKDYN     Doyon, Limited       AKVLN     MTNT, Limited       AKVLN     MTNT, Limited       AKAKA     Native Allotments       AKADD     Anchorage Field Office       AKOP     Central Yukon Field Office       AKDP     MTNT, Limited       AKDP     ANCSA Regional/AF       AKDP     MTNT, Limited       AKDP     ANCSA Village/AFS       AKDP     MTNT, Limited       AKDP     ANCSA Village/AFS       AKDP     MTNT, Limited       AKDP     ANCSA Village/AFS       AKDP     Anchorage Field Of       BLM     AFS       Question of BLM     AFS       Question of BLM     AFS       Question of BLM     AFS	PPMS     231185     PDPPMS     Hog Butte     L       Unit ID     Unit Name     Option       AKDYN     Doyon, Limited     Full       AKDYN     Doyon, Limited     Limited       AKVLN     MTNT, Limited     Full       AKVLN     MTNT, Limited     Full       AKVLN     MTNT, Limited     Limited       AKVLN     MTNT, Limited     Limited       AKAKA     Native Allotments     Full       AKADD     Anchorage Field Office     Limited       AKOP     Central Yukon Field Office     Limited       AKDP     MTNT, Limited     ANCSA Regional/AF       AKDP     MTNT, Limited     ANCSA Village/AFS       AKDP     Mative Allotments     BIA       AFS     Anchorage Field Of     BLM       AFS     Central Yukon Field     AK DNR	PPMS       231185       PDPPMS       Hog Butte       L       TAD         Unit ID       Unit Name       Option       Acression         AKDYN       Doyon, Limited       Full       21,63         AKDYN       Doyon, Limited       Limited       21         AKDYN       Doyon, Limited       Limited       21         AKVLN       MTNT, Limited       Full       303         AKVLN       MTNT, Limited       Limited       2.         AKAKA       Native Allotments       Full       159         AKADD       Anchorage Field Office       Limited       3,11         AKCYD       Central Yukon Field Office       Limited       3,11         AKCYD       Central Yukon Field Office       Limited       3,11         AKCYD       Central Yukon Field Office       Limited       3,11         AKDI       MTNT, Limited       ANCSA Regional/Af AFS       51,71         AKDI       MTNT, Limited       ANCSA Village/AFS AFS       51,71         AKDI       MTNT, Limited       ANCSA Village/AFS AFS       51,71         AKDI       MTNT, Limited       ANCSA Village/AFS AFS       51,71         AKDI       Anchorage Field Of       BLM       AFS       51	Unit ID       Unit Name       Option       Acres         AKDYN       Doyon, Limited       Full       21,637.84         AKDYN       Doyon, Limited       Limited       21.54         AKVLN       MTNT, Limited       Full       303.93         AKVLN       MTNT, Limited       Limited       2.51         AKAKA       Native Allotments       Full       159.98         AKADD       Anchorage Field Office       Limited       3,113.58         AKCYD       Central Yukon Field Office       Limited       51,783.71         AKPI       Doyon, Limited       ANCSA Regional/Af       AFS         AKDI       MTNT, Limited       ANCSA Village/AFS       AFS         Native Allotments       BIA       AFS       AFS         Private       AK DNR       AK DNR       AK DNR

AICC Predictive Services - Intelligence/Reports

## Fuels

## • Tools on the <u>AICC website</u>

	ska Interagency pordination Center			
National         AICC Home           Incident Information         Alaska Fires           Interagency Newsroom         Interagency Newsroom	Alaska Fire Service Ab Logistics and Dispa Alaska Interagency			
InciWeb Predictive Services Intelligence / Reports	Mobilization	gency Mobilization Guid	CAI	D Capturing Alaska Initial Fire Strategy in WildCAD- E 📆
Maps / Imagery / Geospatial Fire Weather Fuels / Fire Danger	Chapter 20 Overhe		🤰 InF	ORM AICC InFORM Sharepoint (restrincted access)
Air Quality Outlooks	Chapter 30 Crews Chapter 40 Equipm Chapter 50 Aircraft	ent and Supplies 📆		AK_WildlandFires_FuelCodes_20231231 InFORM 2.0 - FAQs (March 2022) InFORM 2.0 - Whats New (March 2022)
Logistics and Dispatch Aviation Crews		t Administration 📆		InFORM Alaska Best Practices - 2021 (v2) 📆 InFORM Fuel Model Guide 📆 InFORM Inspector Users Guide 📆
Equipment/Supply Incident Management Teams Overhead	Chapter 80 Forms Chapter 90 Directo Executive Summar	TV 🔁		InFORM required fields 2024
Out of State Resources Dispatch Operations D110		Change Request Form cy Standards for Resou	TDC	NWCG Wildfire Cause Data Standard 📆 DC FAMIT Dashboard (IROC) <i>愛</i>

## Use caution with Derive

SITE DESCRIPTORS				
FUEL GROUP	Timber		Ŧ	_
FUEL MODEL	TU4	-	×	DERIVE

### 🗟 🖸 🖾 🔁 🔁 🗐 🚳

#### Mississippi 2024 14

Ounit Yea		Type Su FI - Wildfire V	ibtype Status	Incident		
Discovery Date	Time 2318		RWIN Incident			
LATILON D,M,S: 63°5	52'36" x 145°58'	30" D,dM: 63°,52.61	x 145°,58.51	dD: 63.87684	x 145.9751	
LOC RESP CMN	T ACTNS DI	ST FREQ LOG N			IRES ICP	AC I
Initial Report of Cond	ditions	Fire Report In	formation			
Fuels	Jurisdiction	Fire #		н	I.	J
					Origin	
Acres	Wind Speed	Sub Unit	#	DNR	Fiscal	Cost
2.5			•	Code 🔻	Agenc 🔻	Apportionme
Dir	Slope	Acres	Cls	03628	AK DNR	Acres Split
		12.35	С	03629	AK DNR	Acres Split
Aspect	Spread	Land Stat	Elevation	- :03630	AK DNR	Acres Split
		Land Otor	Lioration	N	AFS	Origin Pays
Complexity Structs	s Threat'd				AFS	Origin Pays
		Contain Date	Time		AFS	Origin Pays
· · · · · · · · · · · · · · · · · · ·		mm/dd/yyyy			AFS	Origin Pays
Initial Strategy		Control Date	Time	31635	AK DNR	Missing Strategy
Monitor	*	mm/dd/yyyy	Ċ.	01636	AK DNR	Origin Pays
Access					AFS	Origin Pays
		Out Date	Time	11638	AK DNR	Origin Pays
Hazards/Concerns		mm/dd/yyyy		13639	AK DNR	Acres Split
				13033	ANDIN	Acros opin

## Initial Strategy

	н	I.	J	К	L	м	N	0	Р	Q	R	S
#	DNR	Origin Fiscal	Cost		USFS	OtherFe	AKDNR	Zone	IRWIN	Origin	Origin Mgmt	,
*	Code 👻	Agenc 🔻	Apportionme 🔻	AFS F 🔻	Pct 🔻	d Pc 🔻	Pct 👻	Cost E 🔻	Cost E 🔻	Owner ( 👻	Optio 🔻	Initial Strateg 👻
Cls		AK DNR	Acres Split				100.00%			Private	Critical	Full Suppression
С	03629	AK DNR	Acres Split				100.00%			Private	Critical	Full Suppression
Elevation		AK DNR	Acres Split				100.00%			State	Critical	Full Suppression
Elevation	N	AFS	Origin Pays	100.00%						BLM	Limited	Monitor
		AFS	Origin Pays	100.00%						BLM	Limited	Monitor
e Time		AFS	Origin Pays	100.00%						BLM	Limited	Monitor
/уу 🗖		AFS	Origin Pays	100.00%						BLM	Limited	Monitor
e Time	31635	AK DNR	Missing Strategy				100.00%			State	Critical	
уу 🖬	01636	AK DNR	Origin Pays				100.00%			State	Full	False Alarm
Time		AFS	Origin Pays	100.00%						BLM	Limited	Monitor
ууу 🛅	:11638	AK DNR	Origin Pays				100.00%			State	Limited	False Alarm
/уу 🔳	13639	AK DNR	Acres Split				100.00%			State	Critical	Full Suppression
	03640	AK DNR	Acres Split				100.00%			Private	Critical	Full Suppression

## UPDATES:

NWCG Fire Cause Standard is now being enforced! FIRE CAUSE

FIRE CAUSE \*

FIRE CAUSE GENERAL \*

FIRE CAUSE SPECIFIC \*

SPECIFIC DETAIL

ACTIVITY / GROUP

AGE CATEGORY \*

CAUSE PROHIBITED? \*

CAUSE COMMENTS

CAUSE INVESTIGATED?

IS TRESPASS?

Human

Other causes

Structure

Adult (18+)

🔾 Yes 💿 No

⊖Yes ⊖No

⊖Yes ⊖No

### **NWCG Event Kind and Category Standard:**



False Alarms = No smoke at all!



Dump fire that stays in the dump = Debris/Product Fire



House fire that does not spread to wildlands = Structure Fire



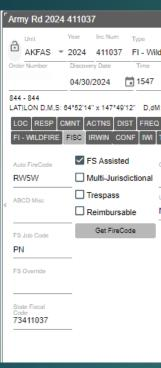
Car fire that does not spread to wildlands = Vehicle Fire



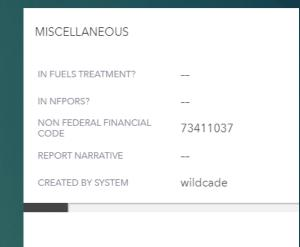
Abandoned campfire that does not leave the ring = Non Statistical Fire

### New Fields

### State Financial Code flowing in the data stream







WildCADe





## New AK Specific Fields in IRWIN but.



s © Esri — Esri, DeLorme, NAVTEQ, TomTom, Intermap, iPC, USGS, FAO, NPS, NRCAN, GeoBase, Kadaster NL, O 3: 63°52'33" x 145°59'3" D,dM: 63°,52.56 x 145°,59.07 Response Area: County: Southeast Fairbanks Census A N: 7083600 Zone: 6 Hemisphere: North Weather Cond: N/A Temp: N/A Wind: N/A Wilderness: N/A Predictive /ones: MID Options: Limited Owner/Manager: AKFWQ-Fort Wainwright, Donnelly TA Quads 250K: MT HAYES

wildcade	Fire Ignition Date Time	-
wildcade	FireManagementOption	-
wildcade	Fire Strategy Confine Percent	-

## **Corrections Post Certification**

- Anyone can unCertify if they have Certification role; however, do not do in a vacuum.
- Local dispatch center needs to be involved due to other data sources.
- AICC needs to be told as well especially if POO changes.

## Questions so far?

## Export Data

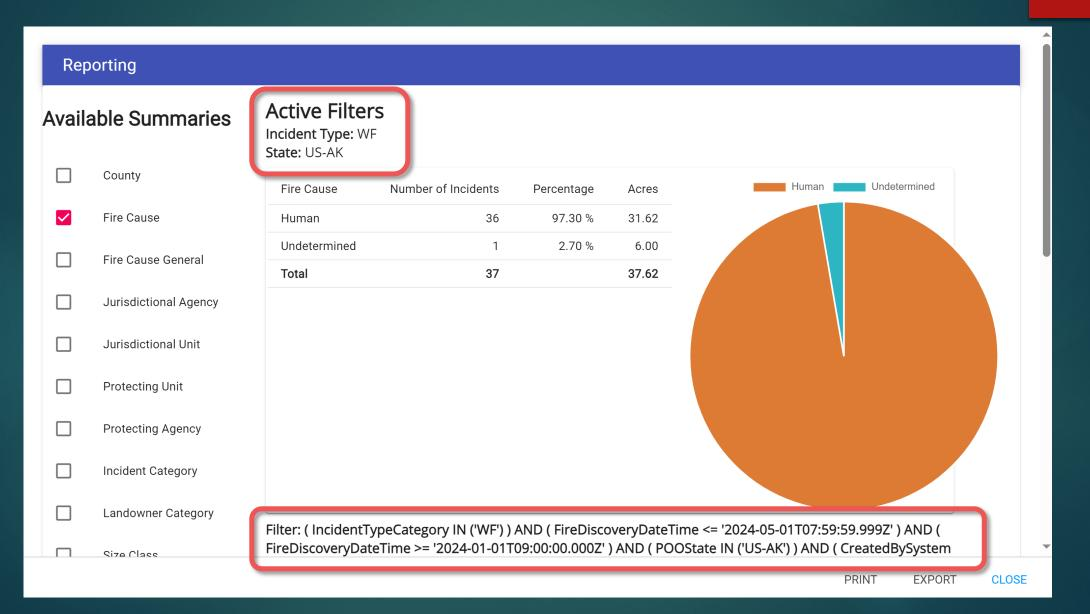
INSPECTOR v2.0.36

BASIC	CUSTOM	Sort by: Incident Name		<u>→</u> <u>=</u>	<	+ Find address or place
Showing All 11 Incidents	;	CERTIFY DOWNLOAD	UPLOAD	SUMMARIES	1	Tolovone me
Location	~		Fire Oire	Discourse		NEW:
Data Sources	~	Incident Name Army Rd	Fire Size 0.1	Discovery 04/30/2024	,	Added Calendar
Incident Status	~	Wildfire ID 2024-AKFAS-411037	FireCode RW5W	Fire Out 04/30/2024		Year
GACC	~	Incident Name Bruhn Rd	Fire Size 0.1	Discovery 04/29/2024		when and a more and the
State •	î ~	Wildfire			>	WATCH OUT!
Initial Fire Strategy	~	ID 2024-AKFAS-411035	FireCode RW16	Fire Out		Download limited to:
Relationships	~	Incident Name Farmers Loop	Fire Size 0.1	Discovery 04/27/2024		• Filters
Incident Category •	Î V	Wildfire ID 2024-AKFAS-411031	FireCode RWY6	Fire Out 04/29/2024	>	Map Extent
Fire Cause	~	Incident Name	Fire Size	Discovery		and a hanna a
Fire Acreage	~	Herried Road Wildfire	0.1	04/26/2024	>	And A A A A A A A A A A A A A A A A A A

A

AK - JENNIFER HR

## Summary Reports



## Update User Screen

- Annual Update
- Confirm Email
- Home Unit ID
- Job Title
- User/Account Management

### Update User Info

InFORM users are required to periodically update their information.

Please ensure that your home unit and job title are provided.

First Name:		AK -	Jennifer
Last Name:		Hroba	ak (GISS)
Email:		jhrobak@	blm.gov
Home Unit ID:			
Job Title:			
		SAVE	CLOSE

## Edit Log

- Similar to IRWIN Observer
- See user that last edited each field
- Very helpful for trouble shooting problems

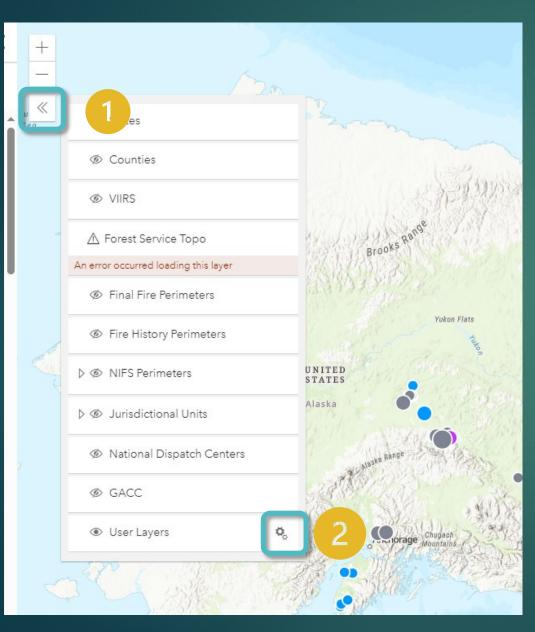
#### INSPECTOR v2.0.39 Adak Reg ACTIONS REPORT CLOSE • 11.51 5.017 1 INCIDENT Adak INCIDENT NAME \* Fire INCIDENT TYPE \* **INCIDENT CATEGORY \*** Wildfire 2022-AKSWS-204078 UNIQUE FIRE IDENTIFIER \* LOCAL INCIDENT 204078 **IDENTIFIER\*** FIRECODE \_\_\_ {D3F15C7C-31A9-4843-A99D-87DCA627A8A7} FORID \* {D6D8294A-0280-46F0-B6F2-023DF4E5E5D0} RELATED IRWIN ID USFS JOB CODE PREFIX \_\_\_ ABCD MISC False IS FS ASSISTED

## Edit Log (continued)

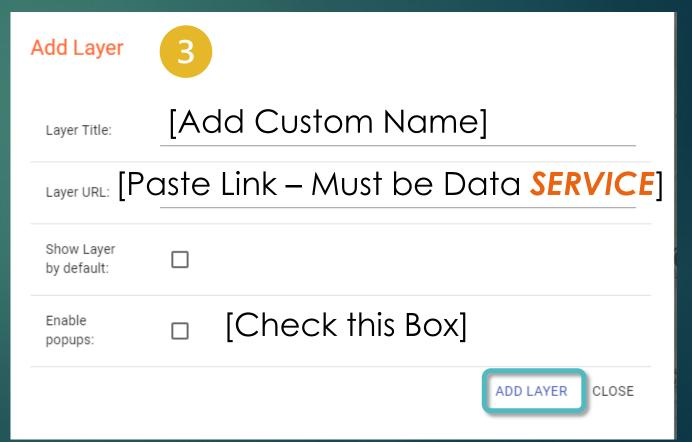
Edit Log ×				
Search by:				
O Unique Fire Identifier				
O FORID Q {D6D8294A-0280-46F0-B6F2-023DF4E5E5D0} SEARCH 3				
IRWIN ID				
Fire Occurence Record ID: 231744 Incident Name: Adak				
Filter by attribute:				
Q Search				
christine.taylor_nifc at 08/14/2022 5:58 PM			$\sim$	
christine.taylor_nifc at 08/20/2022 11:19 PM			~	
jhumphrey_nifc at 08/24/2022 11:46 PM		4	^	
Attribute	Changed From	Changed To		
INFORM User Name	christine.taylor_nifc	jhumphrey_nifc		
Initial Response Date	NULL	05/12/2022 4:30 PM		
InFORM Last Modified Date	08/20/2022 3:19 PM	08/24/2022 3:46 PM		
christine.taylor_nifc at 09/01/2022 8:11 PM			~	
bseifert_nifc at 09/07/2022 7:58 PM			~	

	A	AK - JENNIFER HROBAK (GISS			
F	<b>C</b>	Edit Log			
	0	Report a new Incident			
	Ê	Data Dictionary			
2		Reports			
TED	Ċ	Sign out			
TES		Contacts			
11	:	Feedback			
	Links Known bugs Irwin Observer InFORM Training Materials InFORM User Guide Sit209 FamWeb NIFC AGOL WFMI Unit ID Module NWCG Fire Behavior Fuel Models				

## Add User Layers:



- Must be Data Service with a link (e.g., NIFC AGOL, AICC ArcGIS Services, etc.)
- Stays with your user profile



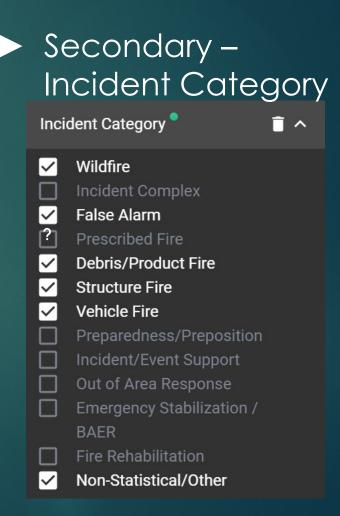
1) Check your filters! #1 Problem!

Reset/Delete your filters to start fresh

INSPECTOR	v2.0.22
BASIC	CUSTOM
Initial Fire Strategy	
Incident Category •	
Uniqueness Score	
Incident Time Zone	~
Reset Fil	ters

 Basic Filters for Current AK incidents

	Data	Sources	•		Î ^	
		<b>IRWIN</b> WFMI Bulk Uplo FireStat	bad			
	State	• <b>•</b>			∎ ^	
	State		Alaska		•	
re Dis	covery [	Date •				<b>i</b> -
Min ▼ 01,	/01/202	24	Ö	Max		



### 2) Data Dictionary - Field Definitions

Edit Log
Report a new Incident
Data Dictionary

AK - JENNIFER HROBAK (GISS) 🔫

А

Reports

ıl.

Data Dictionary				×
INSPECTOR Name	Field Name	Definition	Data Type	INSPECTOR UI Grouping
**ABCD Misc	ABCDMisc	A code used to indicate the Forest Service job accounting code for the incident. This is specific to the Forest Service. Usually displayed as 2 char prefix on FireCode.	varchar(4)	Incident
Activity / Group	FireCauseActivityGroup	For Fire Cause, further refines information for prevention programs for targeted messaging. Examples: Private/Residential; Farming/Ranching; Logging	domain	Fire Cause/Fire Summary
Age Category	NA	For Fire Cause, when Human, discriminates between children (0-12), adolescents (13- 17), and adults (18+)	domain	Fire Cause/Fire Summary
Calculated Size (ac)	CalculatedAcres	A measure of acres calculated (i.e., infrared) from a geospatial perimeter of a fire. More specifically, the number of acres within the current perimeter of a specific, individual incident, including unburned and unburnable islands. The minimum size must be 0.1.	double	Size
Cause Comments	FireCauseComments	Add comments related to Fire Cause	Text box	Fire Cause/Fire Summary
Cause Investigated?	IsFireCauseInvestigated	Indicates if an investigation is underway or was completed to determine the cause of a fire.	boolean	Fire Cause/Fire Summary

### 3) AICC – Dispatch Operations <u>Website</u>

#### InFORM

AICC InFORM Sharepoint (restrincted access) AK\_WildlandFires\_FuelCodes\_20231231 InFORM 2.0 - FAQs (March 2022) InFORM 2.0 - Whats New (March 2022) InFORM Alaska Best Practices - 2021 (v2) InFORM Alaska Best Practices - 2021 (v2) InFORM Fuel Model Guide InFORM Fuel Model Guide InFORM Inspector Users Guide InFORM required fields 2023 InFORM required fields 2023 NWCG Wildfire Cause Data Standard

#### IROC

FAMIT Dashboard (IROC) 👩

#### IRWIN

How to Access IRWIN Observer 👩 IRWIN Observer Website 👩 Will be replaced with 2024 AK Interagency Business Rules

If will be doing a lot of data QC, request access to IRWIN Observer. Great for trouble shooting!!

### 4) InFORM Website

- Agency User Managers (BIA, BLM, NPS, FWS, USFS & NASF) Request InFORM Roles
- Tips
- User Guide
- Feedback

5) AICC InFORM Help: Jennifer Humphrey

### InFORM User Managers by Agency

### BIA

Unit ID	User Manager	Email
All BIA/Tribes (primary point of contact)	Steven Larrabee	steven.larrabee@bia.gov
All BIA/Tribes (alternate point of contact)	Jeniffer LaCounte	jeniffer.lacounte@bia.gov

#### BLM

Unit ID	User Manager	Email
Alaska	Jennifer Humphrey	jhumphre@blm.gov
	Jennifer Hrobak	jhrobak@blm.gov

# Questions?

Jennifer Humphrey jhumphre@blm.gov 907-356-5690

Jennifer Hrobak jhrobak@blm.gov 907-356-5866